

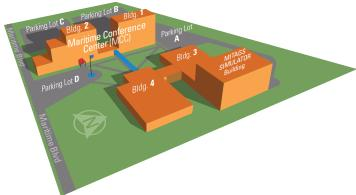
Directions Overview

Central Location

Just 4 miles (or 10 minutes) from Baltimore-Washington International (BWI) Thurgood Marshall Airport and the BWI Amtrak Train Station, MCC offers complimentary shuttle service to and from both locations.

MCC is also accessible throughout the Mid-Atlantic region via I-95, MD-295, and I-695. Complimentary parking is available onsite.

MITAGS-MCC CAMPUS LOT AND BUILDING LOCATIONS



Building #1 - North Tower:

This building includes Meeting Rooms 2–8 North. We suggest you park in Lots C or D.

Building #2 - South Tower:

This building includes the Main Lobby, Chesapeake Dining Room, Front Desk, Meeting Rooms 2–7 South, and Deckrooms A & B. We suggest you park in Lots C and D.

Building #3 - North Academic Building:

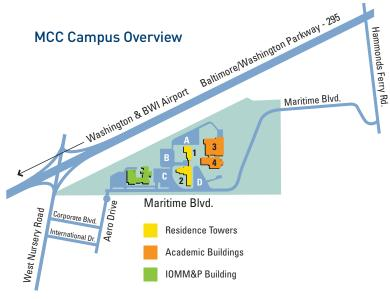
This building includes Classrooms 1, 2, and 3, Rooms A-300 to A-315, the Auditorium, and the Bridge Room. We suggest you park in Lot A.

Building #4 - South Academic Building:

This building includes Rooms A-111 to A-129, the Administration Offices, and the Computer Lab. We suggest you park in Lot D.

MCC Area Overview 695 Beltway **Baltimore** Maritime Conference Center **BWI** Airport and Amtrak® S 100 495 Beltway 50 **Dulles** Airport IAD Annapolis Washington, D.C. 301

Reagan National Airport DCA





Driving Directions

Northbound

1. From BWI Airport:

From airport ramp, take 195 to the Baltimore/Washington Parkway (MD-295 North). Continue to the West Nursery Road exit. At the end of exit, bear right onto West Nursery Road. Go to first traffic light and turn left onto Corporate Blvd. Go to the first street and turn left onto Aero Drive. Enter through gate, turning right onto Maritime Blvd.

2. From BWI Amtrak® Station:

At light, turn left onto Route 170 (Camp Meade Rd). Continue on Rt 170 to I-195. Follow 195 to the Baltimore/Washington Parkway (MD-295 North). Follow MD-295 North to the West Nursery Road exit. At the end of exit, bear right onto West Nursery Road. Go to first light and turn left onto Corporate Blvd. Go to the first street and turn left onto Aero Drive. Enter through gate, turning right onto Maritime Blvd.

3. From South via the Baltimore/Washington Parkway (MD-295): Go North to the West Nursery Road exit (just after the BWI exit). Bear right at the end of ramp onto West Nursery Road. Go to first accessible light and turn left onto Corporate Blvd. Go to the first street

and turn left onto Aero Drive. Enter through gate, turning right onto Maritime Blvd.

4. From South via I-95:

Go North to 195 East. Take 195 East to the Baltimore/Washington Parkway (MD-295 North). Proceed as in #3 above.

5. From South via Rt. 3/301, I-97, Rt. 2: (Preferred)

Go North to MD-100. Go West to Baltimore/Washington Parkway [MD-295 North], then proceed as in #3 above.

(Alternative) – Go North to the Baltimore Beltway (695). Take 695 West towards Baltimore/Towson (not the Key Bridge). Take exit 7, Baltimore/Washington Parkway (MD-295 South). Proceed using Southbound directions.

Southbound

1. From the Baltimore-Washington Parkway (MD-295 South):

Go South on the Baltimore/Washington Parkway (MD-295 South) to the West Nursery Road exit (first exit south of 695 Baltimore Beltway). At the end of the ramp, turn left at the light onto West Nursery Road. Turn left onto Corporate Blvd. Go to the first street and turn left onto Aero Drive. Enter through gate, turning right onto Maritime Blvd.

2. From North via I-95 using the Ft. McHenry Tunnel:

Head South through the Ft. McHenry Tunnel. Take the third exit after the tunnel, Baltimore/Washington Parkway (MD-295 South). Proceed as in # 1 above.

3. From North via the Baltimore Beltway (695):

From 695 (South), 83, 70, or 95, take the Baltimore Beltway (695 South) towards Glen Burnie. Take exit 7, the Baltimore/Washington Parkway (MD-295 South). Proceed as in #1 above.

4. From Downtown Baltimore via I-395:

Take 395 South to 95 South. Exit left onto the Baltimore Beltway (695 East). Take exit 7, the Baltimore/Washington Parkway (MD-295 South). Proceed as in # 1 above.

From Car Rental Area Near BWI

Head northeast on New Ridge Road toward Stoney Run Road. Turn right onto Stoney Run Road. Turn right onto MD-170N. Merge onto I-195W. Take exit 2A fro MD-295N. Take W. Nursery Rd exit. From W. Nursery Rd turn left onto Corporate Boulevard, then left onto Aero Dr. Enter through gate, turning right onto Maritime Boulevard.

Additional Information

PARKING INFORMATION:

Once on Maritime Blvd., follow the blue lines to visitor parking lots **A**, **B**, **C**, or **D**. After parking, please visit the front desk, which is located in the **South Tower (Building # 2)**, for directions to your specific meeting room.

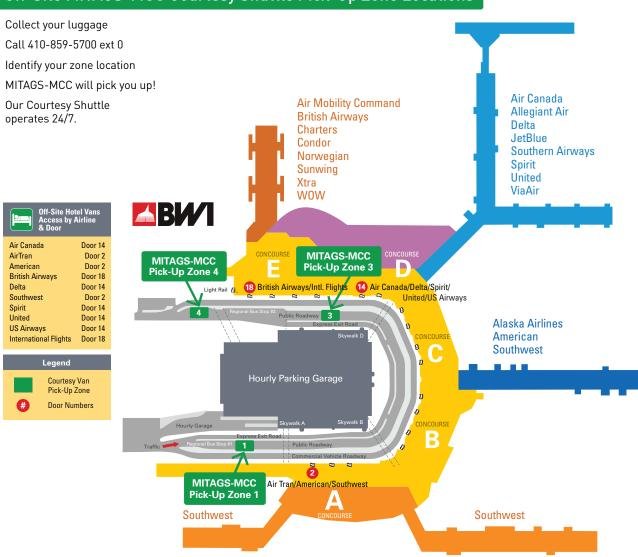
ADDITIONAL INFORMATION

For additional information on directions, please contact the front desk at (410) 859-5700, extension 0. Additional information is also available via the MCC website at www.mccbwi.org.





Off-Site MITAGS-MCC Courtesy Shuttle Pick-Up Zone Locations



Local Transportation Options

MITAGS-MCC Courtesy Shuttle: Call 410-859-5700, Press 0

The shuttle will pick up and drop off at **BWI Thurgood Marshall Airport** and the nearby **light rail station** where you can choose from the connection options below:

MARC Train Service operates Sunday through Saturday

http://mta.maryland.gov/marc-train

Select Penn Line for destinations from BWI Airport. MARC Train Service is a commuter rail system whose service areas include Harford County, Maryland; Baltimore City; Washington D.C.; Brunswick, Maryland; Frederick, Maryland and Martinburg, West Virginia.

Airport Shuttles

http://www.airportshuttles.com/supershuttle.php?qclid=CJuF7aj7u6wCFcFw4AodBSUUpq

Light Rail BWI Airport to Hunt Valley

http://mta.maryland.gov/light-rail

DAILY SERVICE: SERVING:

From 5:00 am to 12:00 am WEEKDAYS From 6:00 am to 12:00 am SATURDAYS From 11:00 am to 7:00 pm SUNDAYS Hunt Valley and BWI Marshall Airport

Hunt Valley/Timonium and Cromwell Station/Glen Burnie

Penn Station and Camden Yards

Washington D.C. Metro Area

http://www.wmata.com/rail/maps/print_map.cfm

DC Metro Schedules - Download Guide

http://free.mytransitguide.com/index.jhtml?partner=^BNH^xdm017&gclid=CPeV7rLQ4L8CFVQV7AodqW4A7Q

Greenbelt express from BWI to Greenbelt metro station http://www.wmata.com/bus/timetables/md/b30.pdf **DC Metro** parking

http://www.wmata.com/rail/parking/

DC Metro fares

http://www.wmata.com/fares/

Amtrak Acela Express

Use: Northeast Corridor timetables

From BWI Airport & Penn Station Baltimore

Serving Boston, New York, Philadelphia, Washington, DC

http://www.amtrak.com/servlet/ContentServer?pagename=Amtrak/HomePage

Silver Route Bus Service

http://www.howardcountymd.gov/Services.aspx?id=644246077

Serving BWI Thurgood Marshall Airport Terminal, BWI MARC Train / Amtrak / Light Rail Stations.

From BWI to two popular shopping destinations: The Mall in Columbia (Apple Store and more) and Arundel Mills Mall (Mega outlet mall).

